

# Chester County Comprehensive Plan Update Public Survey Results



#### L3 Public Survey: INTRODUCTION



Between May 15 and July 5, 2017, an interactive, online public survey was conducted to help identify priorities for the future of Chester County as part of Landscapes3, the county's next long-range comprehensive plan.

The information gathered from the survey will serve as an important element in the development of Landscapes3.



#### L3 Public Survey: INTRODUCTION

- 5,978 individuals took the survey over the course of 51 days.
- The public was encouraged to participate through an aggressive marketing and awareness campaign.
- Screen one provided background information.





#### L3 Public Survey: COMMENTS ON SURVEY FORMAT

This is a great survey for residents to give their input rather than just board members. Chester County is so much more than just numbers and data on a planning spreadsheet.

Great survey!
Vibrant colors and a simple, intuitive interface!

Worst
designed and
most difficult
to use survey I
have EVER
seen!





- Participants were first asked to prioritize topics of most importance to them.
- They were provided eight topics, and could prioritize their top five.



#### The eight topics for consideration were:

- Healthy Lifestyles
- Sense of Place
- Vibrant Economy
- Transportation Options

- Modern Infrastructure
- Guiding Growth
- Open Space & Environment
- Housing Options

The images and accompanying descriptions for these eight topics are provided on the following slides.



#### **Open Space & Environment**



Preserve woodlands and streams, provide parks and trails, and protect farmland.



# L3 Public Survey: SCREEN TWO, PRIORITIES Healthy Lifestyles



Enhance access to parks, trails, recreation, healthy food, community programs, and emergency services.



# L3 Public Survey: SCREEN TWO, PRIORITIES Guiding Growth



Direct development to our towns while protecting open space, farmland, and community character.



#### **Sense of Place**



Preserve the county's legacy and cultural heritage by protecting historic resources and distinctive scenic, cultural, and natural features.



# L3 Public Survey: SCREEN TWO, PRIORITIES Vibrant Economy



Sustain a vital and diverse economy by promoting locally important industries and employment centers.



# L3 Public Survey: SCREEN TWO, PRIORITIES Housing Options



Create a broad range of housing choices for all residents, including affordable opportunities and senior living options.



#### **Transportation Choice**



Promote a diversity of transportation options, such as bicycle and pedestrian, public transit, and congestion management strategies.



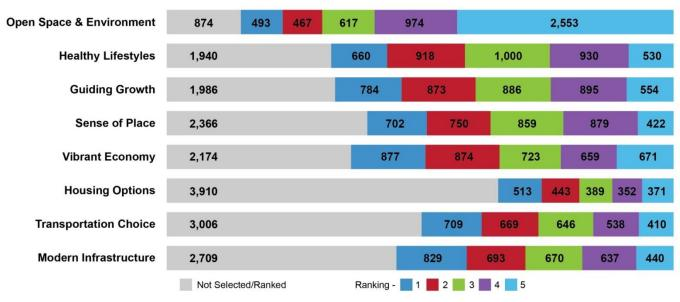
#### **Modern Infrastructure**



Ensure public utilities and infrastructure, such as sewer, water, and telecommunications, serve current and future demand.



The graph below identifies the number of times each topic was not selected as important for ranking, and the number of times each topic was ranked as a one through five value in importance (5 being most important). Participants could prioritize five of the eight topics.



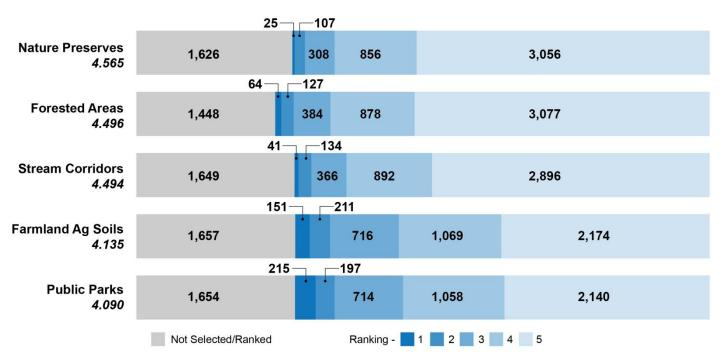




- After prioritizing topics, participants were asked to rank concepts within their top five topics through a visual preference exercise.
- This consisted of a series of images that participants rated one through five with one being the least preferred and five being the most preferred.

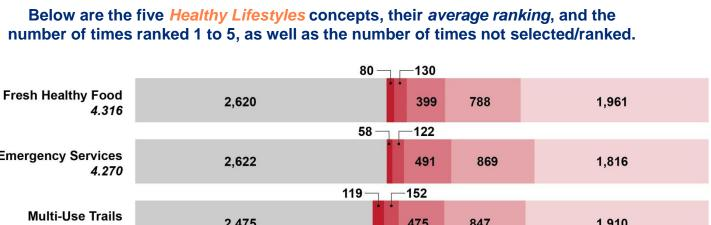


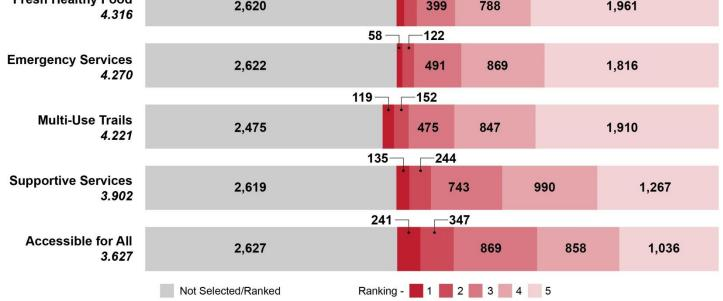
Below are the five *Open Space & Environment* concepts, their *average ranking*, and the number of times ranked 1 to 5, as well as the number of times not selected/ranked.









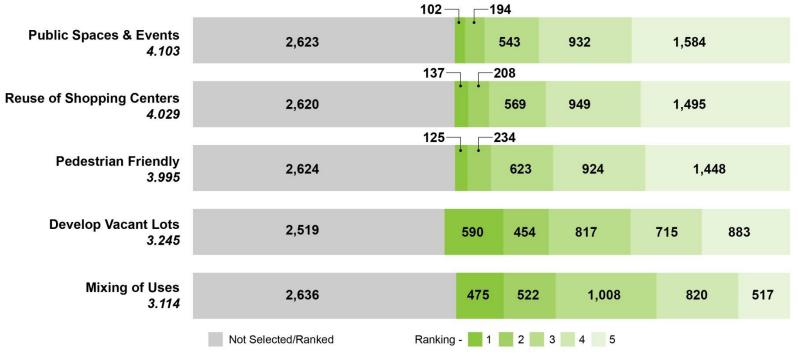






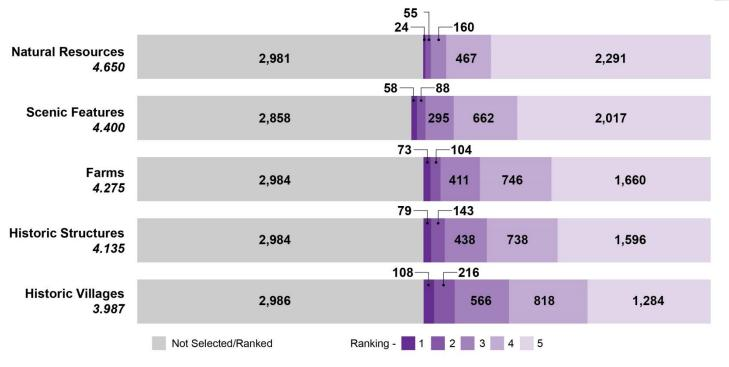
Below are the five *Guiding Growth* concepts, their *average ranking*, and the number of times ranked 1 to 5, as well as the number of times not selected/ranked.







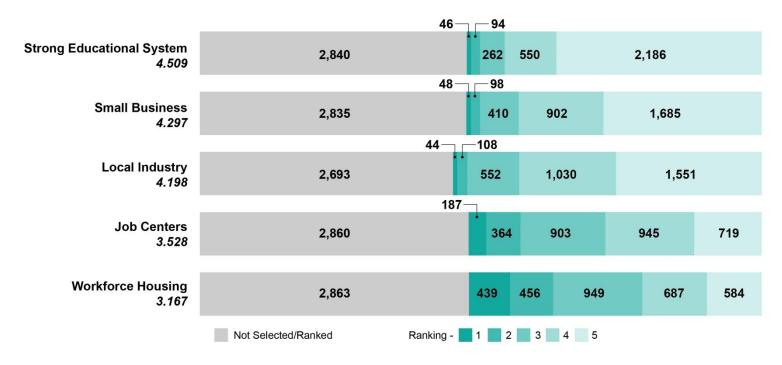
Below are the five Sense of Place concepts, their average ranking, and the number of times ranked 1 to 5, as well as the number of times not selected/ranked.







Below are the five *Vibrant Economy* concepts, their average ranking, and the number of times ranked 1 to 5, as well as the number of times not selected/ranked.







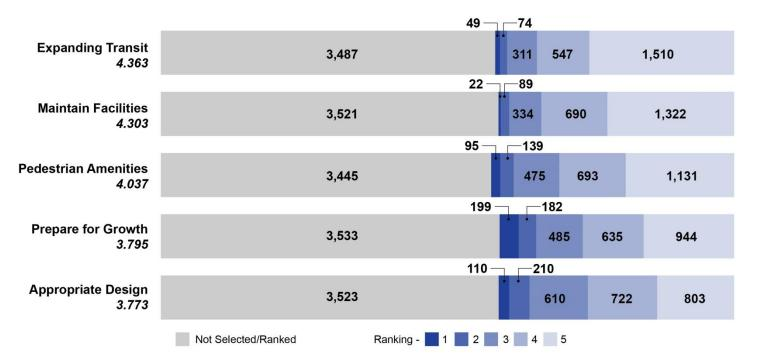
Below are the five *Housing Options* concepts, their average ranking, and the number of times ranked 1 to 5, as well as the number of times not selected/ranked.







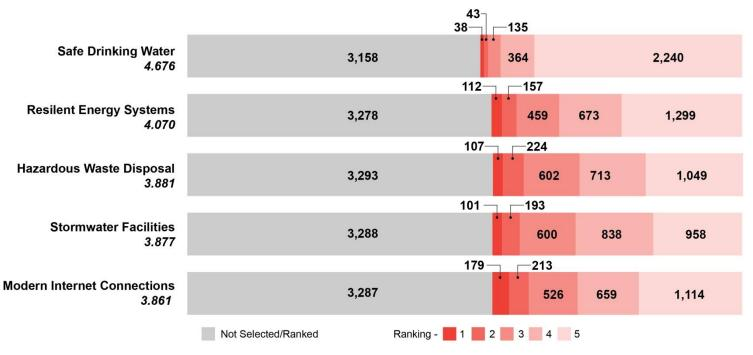
Below are the five *Transportation Choice* concepts, their average ranking, and the number of times ranked 1 to 5, as well as the number of times not selected/ranked.







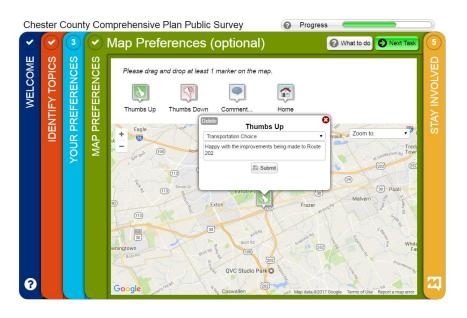
Below are the five *Modern Infrastructure* concepts, their average ranking, and the number of times ranked 1 to 5, as well as the number of times not selected/ranked.







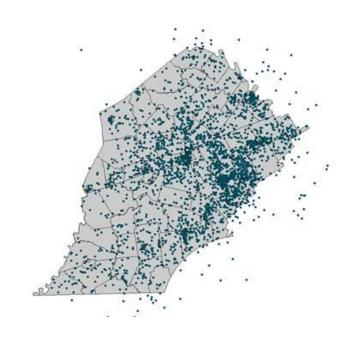
#### L3 Public Survey: SCREEN FOUR, MAP PREFERENCES



- Once complete with the visual preference exercise, participants were encouraged to mark on a map to indicate their home, locations that were a "thumbs up", or locations that were a "thumbs down."
- These pinpoints could further be categorized based on the previous topical areas (such as sense of place or transportation choice).
- Additional comments for pinpoints were permitted.



# L3 Public Survey: SCREEN FOUR, MAP PREFERENCES Home Pinpoints

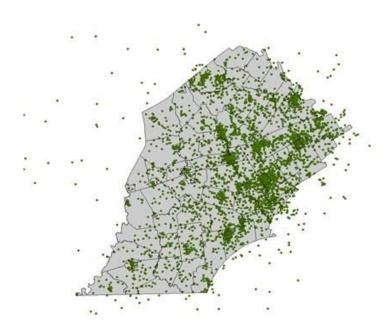


- 49 percent (or 2,959 participants) of those who participated in the survey provided a pinpoint for their home.
- Home pinpoints were located in every township, borough and city in Chester County.



### L3 Public Survey: SCREEN FOUR, MAP PREFERENCES

#### **Thumbs Up Pinpoints**

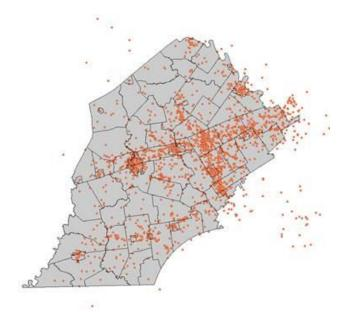


- 6,704 "thumbs up" were noted, covering every township, borough and city in Chester County.
- Represented a wide array of places from streetscapes in boroughs to farms in the western portion of the county.



## L3 Public Survey: SCREEN FOUR, MAP PREFERENCES

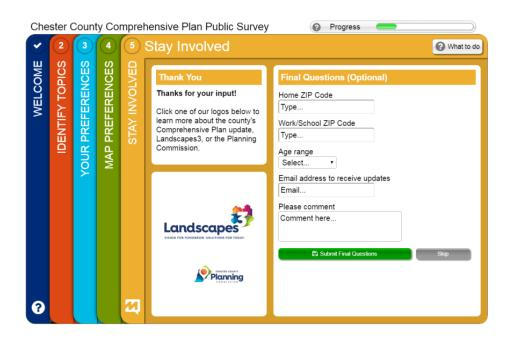
#### **Thumbs Up Pinpoints**



- 2,880 "thumbs down" were noted, covering every township, borough and city in Chester County.
- Represented a wide array of concerns from roads needing repair to areas of potential overdevelopment.



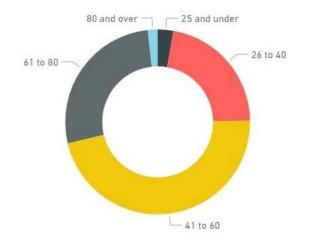
#### L3 Public Survey: SCREEN FIVE, STAY INVOLVED



- The last screen of the survey asked participants to provide basic demographic and location information. Providing this information was optional.
- Additional comments could also be left on this screen.
- Demographic and location information included:
  - Age range
  - Home zip code
  - Work/school zip code



# L3 Public Survey: SCREEN FIVE, STAY INVOLVED Age Range



 3,580 participants provided age range information, which represented 60 percent of all participants.

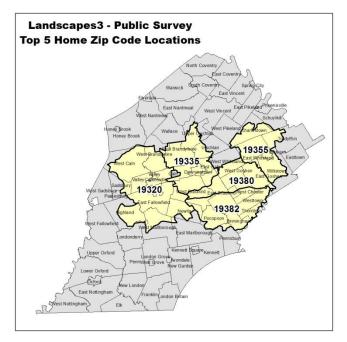
#### Age range:

- 41 to 60 1,678 participants or 46.9 percent
- 61 to 80 947 participants or 26.5 percent
- 26 to 40 798 participants or 22.3 percent
- 25 and under 98 participants or 2.7 percent
- 80 and over 59 participants or 1.6 percent

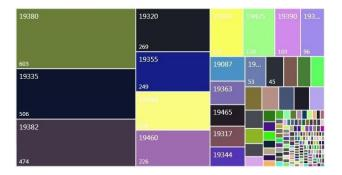


#### L3 Public Survey: SCREEN FIVE, STAY INVOLVED

#### **Home Zip Code**



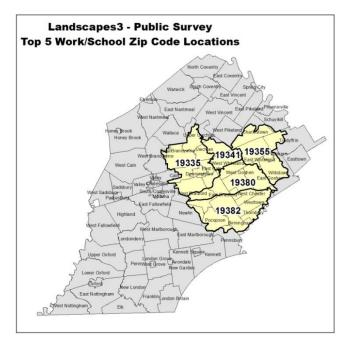
- Of those who provided their home zip code, the top five were:
  - 603 from 19380 West Chester area
  - 506 from 19335 Downingtown area
  - 474 from 19382 West Chester area
  - 269 from 19320 Coatesville area
  - 249 from 19355 Malvern area
- 166 different home zip codes were provided overall





#### L3 Public Survey: SCREEN FIVE, STAY INVOLVED

#### Work/School Zip Code



- Of those who provided their work/school zip code, the top five were:
  - 630 from 19380 West Chester area
  - 255 from 19382 West Chester area
  - 215 from 19335 Downingtown area
  - 195 from 19341 Exton area
  - 166 from 19355 Malvern area
- 262 different work/school zip codes were provided overall





A variety of comments were provided throughout the survey. Following is a sampling of comments.

Urban redevelopment is a sustainable (practice) that preserves open space, takes advantage of our existing infrastructure, supports technology, culture and the arts.

Planning is nice; implementation is even better.

Chester County is getting too crowded!
The very things everyone comes to Chester County for are being destroyed by everyone coming to Chester County!

It is important that any development is diverse and that the economy include opportunity for innovation.



CC generally doing a good job of planning in a county with so many municipalities. The more we can consolidate, the less waste of our resources. It kills me that we are supporting 12 school administrations & 73 separate municipalities. Way too much duplication of effort.

The need for more affordable housing in Chester County is the top priority in my opinion. Many people are being 'priced out' of **Chester County due to the** majority of the housing being built (rental and for sale) is vastly over priced especially in Phoenixville and Kennett Square.



I am only a young college student but I care very much about my community and wish to see the wonderful things in it, such as parks and libraries, preserved for future generations.

Having a young family, we feel it's incredibly important to look ahead and plan for growth in our area. We live in a beautiful county and we need to keep it that way and initiatives such as this are imperative to providing a road map to preserving areas of the county while also making and planning for growth.

**Expanding transit** (rail or bus) is critical - as an employer, I have a very difficult time hiring local help due to transportation issues. Prepare for growth!

Decent, affordable housing is necessary for a vibrant economy. Not everyone can afford a huge residence. We need more housing that is affordable for more modest incomes as well.

We are not the creator of these wonderful gifts, just caretakers. So we don't have the right to destroy nor change it.



## Stay Involved!

Attend the public meeting:
October 26, 2017
West Whiteland Township Building

For details and to follow the Landscapes3 process visit: www.chescoplanning.org



